

# **ŌTAUTAU**

**Community Response Plan** 













# Contents

| Otautau Community Response Plan           | 2  |
|---|----|
| How to Stay Informed During an Emergency  |    |
| Purpose of the Community Response Groups  |    |
| Community Details                         |    |
| Ōtautau Community Hazard and Risk Summary | 7  |
| Key Identified Local Resources            | 11 |
| Community Emergency Hubs                  | 15 |
| Community Response Group Contact Lists    | 17 |

Printed version is no longer controlled, check EMS website for current plan.

# **Ōtautau Community Response Plan**



**Emergency Management Southland contact details** 

• Website: https://www.cdsouthland.nz

• *Phone:* 0800 76 88 45

• *Email:* ems@cdsouthland.nz

• Facebook: @cdsouthland (Emergency Management Southland)

• *Instagram:* @southlandcdem

If you would like to become part of the Ōtautau Community Response Group or have any questions, please contact Emergency Management Southland.

## **How to Stay Informed During an Emergency**

Visit <a href="https://cdsouthland.nz/useful-things/">https://cdsouthland.nz/useful-things/</a> for information on:

- Helpful resources
- Tsunami maps
- Weather
- · River heights
- Power outages
- Roads
- Geonet (Earthquake information)

#### Local radio stations to listen to during an emergency

| Station           | Frequency   |  |
|-------------------|---|--|
| The Hits          | Te Anau 90.4FM & rest of Southland 98.8FM                         |  |
| Hokonui           | All of Southland 94.8FM   |  |
| More FM           | Te Anau 96.0FM & rest of Southland 89.2FM                         |  |
| Newstalk ZB       | All of Southland 864AM  |  |
| Radio New Zealand | Te Anau 101.6FM, Milford Sound 92.0FM & rest of Southland 101.2FM |  |
| Radio Southland   | All of Southland 96.4FM   |  |

#### Antenno

Receive notifications direct to your phone on council services, flood warnings, hazards, roadworks, service disruptions, community events, and more. You can also use Antenno to

tell us about things that need our attention, or give us feedback, direct through the app. Antenno is available for free for iPhone and Android devices. Setup is easy and doesn't require signing-up.



## **Purpose of the Community Response Groups**

#### Community Response Groups planning for an emergency

The more prepared a community is, the more likely it is that the community will be able to look after themselves and others. This plan contains a short demographic description of the Ōtautau area, information about key hazards and risks, information about Emergency Community Emergency Hubs, where the community can gather, and important contact information to help the community respond effectively. Members of the Ōtautau Community Response Group, along with Emergency Management Southland staff, have developed the information contained in this plan. The plan is a living document and can be updated at any time through Emergency Management Southland.

#### Community Response Groups during an emergency

During an emergency response, the Community Response Group will be Emergency Management Southland's first point of community contact in an emergency, therefore they play a crucial role in supporting affected communities. The group will be asked to activate by Emergency Management Southland or self-activate to provide immediate short-term assistance during an emergency. The Community Response Group works closely with Emergency Management Southland to ensure that resources are effectively distributed and that vulnerable populations are identified and supported. By leveraging local knowledge and networks, the Community Response Group helps to maintain a safe place, communicate vital information, and foster community resilience, ensuring a coordinated and compassionate response to an emergency.

#### Community Response Groups into recovery

Community Response Groups will be vital during the recovery of a community. They will be able to act as a connection between the community and the recovery team. They will have key local knowledge and understand the effects of decisions on the local community and will be able to identify areas of most importance to the community and suggest ways to work towards the communities' end goals. The process around community recovery will be described in greater depth in the Southland Recovery Plan which can be found on our website: https://www.cdsouthland.nz



## **Community Details**

#### Demographic details



Ōtautau is a small rural settlement in Western Southland, situated approximately 40 kilometres North-West of Invercargill and east of Tūātapere. It lies along the Aparima River, nestled in a scenic valley surrounded by rolling farmland and native bush. It sits within the Waiau/Aparima Ward of the Southland District Council. lt covers 2.60 km2 (1.00 sq mi) and is part of the much larger Ōtautau statistical area

which has a population of 2,841 residents (StatsNZ 2023 census). The town is often referred to as the "Heart of Western Southland". It often serves as a base for those traveling to the Fiordland National Park area.

Ōtautau was established in the 1860s as a wagon stop on the gold-digging route from Riverton to Wakatipu. Historically, sawmilling and agricultural support have been important to the town. Sawmilling was a significant employer in Ōtautau from the town's establishment until the closure of the Bright Wood sawmill in 2009.

Known for its close-knit community, the town serves as a hub for the surrounding farming areas. Its modest population size contributes to its friendly, village-like atmosphere, where residents often participate in local events and support community initiatives. Despite its small size, Ōtautau plays an important role in the region, offering essential services and a connection to Southland's agricultural heritage.

The township is situated where two water bodies meet: the Aparima River and the Ōtautau Stream. The Ōtautau Stream is the towns biggest risk as far as emergency events are

concerned. If the stream gets to 2.7 metres above normal level, then sandbagging at the bridge needs to take place to complete the stop bank system. In 1984 the township flooded extensively and there were talks of relocating the town.



#### Identified potential vulnerable sub communities

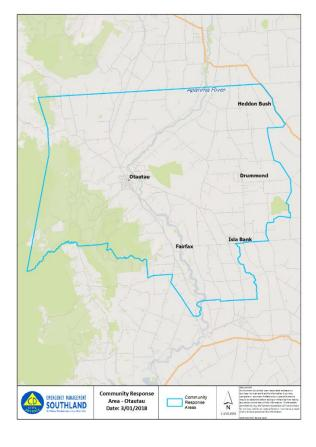
Emergencies affect all of us. Depending on the nature, extent and timing of an emergency, some people can be more affected than others. We need to ensure equity in response to improve assistance to all in the community. Groups who may need consideration include:

- Schools: Ōtautau School, Ōtautau Playcentre, Drummond School, Heddon Bush School.
- People with disabilities including mobility issues.
- Elderly living on their own, including the Senior Flats located on King Street.
- Elderly people in the community with no phone/internet.
- Rurally isolated people including migrants and temporary workers.
- Backpackers.
- People with high-risk medical and health conditions.

#### Neighbouring communities

In an emergency, it's important that neighbouring communities work together to support each other. Nearby communities can provide help if your own community is overwhelmed or unable to meet all its needs. This might include sharing resources like emergency shelters, equipment, vehicles, or trained personnel. Likewise, your community may assist others by sending support when they are in need. Reach out to the following communities during an emergency:

- Drummond
- Nightcaps/ Ohai
- Heddon Bush
- Fairfax
- Thornbury



#### Significant local treasures/ assists

Every community has special places, items, or traditions that are important to its identity — such as marae, historic buildings, taonga, community centres, or natural landmarks. These are considered significant local treasures, and while protecting people is always the top priority during a natural disaster, it's also worth planning how to protect these treasures if it's safe to do so. Following local treasures have been identified by the community:



- Ōtautau War Memorial
- Ōtautau Museum
- Art Gallery Building
- Schools
- Medical Centre
- Fire Brigade
- St Johns
- Cemetery
- Church
- Services Eg. Chemist, vet, supermarkets
- Fairfax Train Station



# **Otautau Community Hazard and Risk Summary**

#### Overview

Hazard and risk information serves to provide a clear understanding of the potential dangers that could impact the community. These hazards and risks outline the nature, characteristics, and potential effects of the hazard, which is crucial to gain an understanding of the dangers the community faces.

#### 1. Flooding

- Risk Level (Priority): High
- **Description:** Ōtautau is prone to riverine flooding, particularly from the Aparima River and Ōtautau Stream. The most significant flood occurred in January 1984 when the Aparima River overflowed into the Ōtautau Stream, inundating the town.
  - Subsequent flood alleviation works, including flood banks, have been constructed to protect the township. The Main Street Bridge may need to be closed to complete the flood bank scheme to help protect the town.
- Impacts: Property damage, road closures, isolation, and potential evacuation.
- Mitigation Strategies:
  - Maintain drainage systems.
  - Elevate important items in flood-prone areas.
  - Prepare sandbags or barriers.
  - Be prepared to evacuate.
- Map Reference: For detailed flood
  risk maps, refer to Environment Southland's hazard maps:
  <a href="https://www.es.govt.nz/environment/hazards-and-protection/town-hazard-summaries/otautau-flood-risk-summary">https://www.es.govt.nz/environment/hazards-and-protection/town-hazard-summaries/otautau-flood-risk-summary</a>



#### 2. Earthquake

- Risk Level (Priority): Medium
- **Description:** While Ōtautau is not located on a major fault line, Southland is within a seismically active region. An Alpine Fault earthquake will cause major disruption to a large area.
- **Impacts:** Building damage, power outages, road disruptions, food network disruption, lack of resources and potential landslides.

#### Mitigation Strategies:

- Secure heavy furniture and appliances.
- o Develop household emergency plans.
- o Practice "Drop, Cover, Hold" drills.
- Map Reference: For New Zealand's active faults map, refer to GNS Science:
   <a href="https://www.gns.cri.nz/data-and-resources/new-zealand-active-faults-map/">https://www.gns.cri.nz/data-and-resources/new-zealand-active-faults-map/</a>

#### 3. Severe weather (Wind, rain, snow, and storms)

- Risk Level (Priority): High
- **Description:** Ōtautau is regularly exposed to a range of severe weather events due to its inland Southland location. These events can occur year-round and include strong winds, heavy rainfall, hail, thunderstorms, and occasional snow or frosts during winter.
- **Impacts:** Power outages, flooding, fallen trees, transportation disruption with road closures, disruption to essential services and damage to homes and farms.

#### • Mitigation Strategies:

- Regularly inspect and maintain roofs, gutters and structures.
- Trim trees near power lines.
- Prepare alternative heating and lighting sources.
- Stockpile essential supplies.
- Stay informed through weather alerts.
- Avoid non-essential travel during severe conditions.

#### 4. Fire (Urban and rural)

- Risk Level (Priority): Medium to High (Seasonal)
- Description: Ōtautau is at risk from both rural and urban fires. During dry summer
  months, the surrounding farmland, grasslands, and vegetation can become highly
  flammable, increasing the risk of rural and vegetation fires. High winds can quickly
  spread fire across open country and into residential areas. In town, house fires and
  structure fires remain a year-round risk. Power outages, wood burners, and the use
  of generators during emergencies can further elevate fire hazards.
- Impacts: Threats to homes, livestock, and human safety.

#### Mitigation Strategies:

- o Create defensible space around properties.
- Develop and practice fire evacuation plans.
- Comply with fire bans and restrictions.

#### 5. Health emergencies

- Risk Level (Priority): Medium
- **Description:** Health emergencies, such as pandemics or outbreaks of infectious disease, can have significant impacts. Events like the COVID-19 pandemic have shown how quickly illness can spread, disrupt daily life, and place pressure on health services. In smaller towns like Ōtautau, access to healthcare may be limited, and isolation from larger centres can affect supply chains and service delivery. Other health risks may include seasonal influenza, gastroenteritis, or contaminated water supplies during flood events. Vulnerable groups such as the elderly or those with chronic health conditions may be at greater risk.
- **Impacts:** Isolation, strain on medical services (Ōtautau Medical Centre, St John), and supply chain disruptions.

#### Mitigation Strategies:

- Promote good hygiene practices, keep hygiene and sanitation supplies at home.
- Strengthen community support networks and encourage vaccination.
- Follow public health guidance and know where to access health support in an emergency.

#### Hazard risk summary table

| Hazard             | Likelihood | Impact   | Priority |
|--------------------|------------|----------|----------|
| Flooding           | High       | High     | High     |
| Earthquake         | Moderate   | Moderate | Medium   |
| Severe Weather     | High       | Moderate | High     |
| Fire (Rual/ Urban) | Moderate   | High     | Medium   |
| Health Emergency   | Moderate   | High     | Medium   |

- Likelihood: Probability that the hazard will occur in or impact Ōtautau.
- **Impact:** The scale of consequences the hazard would have on the community (people, infrastructure, economy, environment).
- **Note:** This assessment has been based on qualitative judgment and local context to guide how likelihood and impact are rated. For example, flooding is "High" likelihood in Ōtautau due to known historical events, even if flood defences are present.

#### Maps and diagrams (Useful links)

- Environment Southland Hazard Summaries: Comprehensive summaries of various hazards affecting towns in Southland, including Ōtautau. It provides detailed flood risk maps for Ōtautau, illustrating areas susceptible to flooding: <a href="https://maps.es.govt.nz">https://maps.es.govt.nz</a>
- **Seismic Hazard Maps:** The New Zealand National Seismic Hazard Model offers maps indicating earthquake probabilities across regions: <a href="https://www.gns.cri.nz">https://www.gns.cri.nz</a>
- **Natural Hazards Portal:** The Natural Hazards Portal allows exploration of various hazard risks and historical claims data: <a href="https://www.naturalhazardsportal.govt.nz">https://www.naturalhazardsportal.govt.nz</a>

#### Identified local critical infrastructure/vulnerabilities

Critical infrastructure refers to essential facilities and systems that support the functioning

and wellbeing of the community. Damage to or disruption of these assets during an emergency could significantly impact Ōtautau's ability to respond and recover.

- The Main Street bridge and foot bridge.
- Food supply: Four Square and Fresh Choice.
- Fuel supply: Allied Petroleum.
- Lifeline utilities: Cell towers, electricity, water and wastewater scheme.
- Key roads: Riverton Ōtautau Road and Ōtautau Wreys Bush Road. Surface flooding on local roads: Often no signage. North of Smellies Bridge. When it fills up (holding pen), it makes you aware if potential flooding.
- Railway line: Water can back up and flood over.



# **Key Identified Local Resources**

The resources listed in this plan are key examples intended to support community preparedness and response. While they represent a broad range of services and support networks, they are not a comprehensive list. Communities are encouraged to identify and connect with additional local organisations, cultural groups, and informal networks that play vital roles in resilience and wellbeing.

Key Emergency Service contacts - For urgent matters please dial 111

| Organisation   | Name               | Phone            | Address                              | Other details                      |
|--|--------------------|------------------|--------------------------------------|------------------------------------|
| Police - Ōtautau   | Nigel<br>Watkinson |                  | 154 Main Street,<br>Ōtautau 9610     | nigel.watkinson@police.govt.nz     |
| Police - Ōtautau   | Natalie<br>Rapira  | 03 225 8446      | 154 Main Street,<br>Ōtautau 9610     | natalie.rapira@police.govt.nz      |
| FENZ - CFO   | Blair<br>Symons    | 027 434 0112     | 4 Alderley Street,<br>Ōtautau 9610   | blair.symons@fireandemergency.nz   |
| FENZ - DCFO  | Kieran<br>Drake    | 027 424 7102     | 4 Alderley Street,<br>Ōtautau 9610   | kieran.drake@fireandemergency.nz   |
| FENZ   | Calvin<br>Thomson  | 027 549 8322     | 4 Alderley Street,<br>Ōtautau 9610   | calvin.thomson@fireandemergency.nz |
| St John – Group<br>Operations<br>Manager –<br>Southland West   | Kat<br>Andrews     | 027 291 5462     | 25 Luxmore<br>Drive, Te Anau<br>9600 | katrina.andrew@stjohn.org.nz       |
| St John – Area<br>operations<br>Manager -<br>Southland         | Braden<br>Stark    | 027 202 3141     | Jed Street,<br>Invercargill 9810     | braden.stark@stjohn.org.nz         |
| Amateur Radio<br>Emergency<br>Communications<br>– Group Leader | Myles<br>Greber    | 020 4002<br>1498 | 40 Orawia Road,<br>Tuatapere 9620    | glsouthland@arec.nz                |

#### **Southland District Council**

| Organisation                 | Phone        | Address                          | Other details                                |
|------------------------------|--------------|----------------------------------|--|
| SDC Ōtautau Office           | 0800 732 732 | 176 Main Street, Ōtautau<br>6910 | sdc@southlanddc.govt.nz                      |
| Water Treatment<br>Plant     | 0800 732 732 | Liemen Street, Ōtautau 6910      | sdc@southlanddc.govt.nz                      |
| Community Partnership Leader | 027 573 5616 | I -                              | Kelly Tagg<br>kelly.tagg@southlanddc.govt.nz |
| Ōtautau Library              | 0800 732 732 | 176 Main Street, Ōtautau<br>9610 | library@southlanddc.govt.nz                  |

Medical and support agencies

| Organisation     | Phone        | Address                  | Other details                      |
|------------------|--------------|--------------------------|------------------------------------|
| Ōtautau          | 03 225 8069  | 176 Main Street, Ōtautau | Anna Nicolson                      |
| Community Trust  | 027 737 3670 | 9610                     | Ōtautautrust@gmail.com             |
| Ōtautau Medical  | 03 225 8099  | Chester Street, Ōtautau  | Natalie Carran                     |
| Centre           |              | 9610                     | natalie.carran@Ōtautauhealth.co.nz |
| Carletons        | 03 225 8321  | 168 Main Street, Ōtautau | maddy@wintonpharmacy.co.nz         |
| Healthcare Depot |              | 9610                     |                                    |
| Ōtautau          | 03 225 8134  | 71 Main Street, Ōtautau  | info@otautauvets.co.nz             |
| Vets Limited     |              | 9610                     |                                    |
| VetSouth Ōtautau | 03 225 8206  | 203 Main Street, Ōtautau |                                    |
|                  |              | 9610                     |                                    |

### Utility services and supplies

| Organisation       | Phone        | Address                                  | Other details                   |
|--------------------|--------------|--|---------------------------------|
| Andrè Bekhuis      | 03 225 8588  | 29 Devon Street, Ōtautau,                |                                 |
| Construction Ltd   | 027 220 6933 | 9610                                     |                                 |
| Drake Plumbing &   | 03 225 8652  | 43A Mary Street, Ōtautau                 | admin@drakeplumbing.co.nz       |
| Drain Laying Ltd   | 0274 247 102 | 9610                                     |                                 |
| Millar Plumbing &  | 03 225 8567  | 120 Main Street, Ōtautau                 | graeme@millarsplumbing.co.nz    |
| Drain Laying Ltd   | 027 434 0705 | 9610                                     |                                 |
| Western Electrical | 03 225 8974  | 184 Main Street, Ōtautau                 | westernelectricalltd@xtra.co.nz |
|                    | 027 439 3787 | 9610                                     |                                 |
| Western Motor &    | 03 225 8314  | 94 Main Street, Ōtautau                  |                                 |
| Tractor Service    |              | 9610                                     |                                 |
| Farmlands          | 03 225 8398  | 175 Main Street, Ōtautau                 | ask@farmlands.co.nz             |
| Ōtautau            |              | 9610                                     |                                 |
| Manson Building    | 021 353 8845 |  | mansonbuilding@yahoo.com        |
| Construction       |              |  |                                 |
| Symons             | 0274340112   | 33 Alderly Street, Ōtautau               | blair@symonscontracting.co.nz   |
| Contracting        |              | 9610                                     |                                 |
| Booth Ag           | 03 225 8277  | 94 Bayswater Road, RD 3,                 | operations@boothag2008.co.nz    |
|                    |              | Ōtautau 9683                             |                                 |
| Rabco Ag Ltd       | 03 225 8488  | 1 Rye St, access via                     | Eddy Rabbit                     |
|                    | 021 362 766  | Rochdale Street, Ōtautau                 | admin@rabco.nz                  |
|                    |              | 9610                                     |                                 |
| Ōtautau Tractor &  | 03 225 8516  | 152 Main Street, Ōtautau                 |                                 |
| Machinery          |              | 9610                                     |                                 |
| Central Garage     | 03 225 8537  | 145-147 Main Street,                     | central.garage@xtra.co.nz       |
| _                  |              | Ōtautau 9610                             |                                 |
| PGG Wrightson      | 03 225 9710  | 178 Main Street, Ōtautau                 | otautaustore@pggwrightson.co.nz |
|                    |              | 9610                                     | 5 15 0 11                       |
| Feral Forge        | 027 276 5536 | 55 Knutsford Road, Ōtautau               | teraitorge@gmail.com            |
| Manufacturing      | 02 225 5000  | 9610                                     | 1000 ō.                         |
| Kings Rural        | 03 225 5899  | Ōtautau depot: 100                       | Main office: 1898 Ōtautau-      |
| Transport          |              | Otautau Wreys Bush Road,<br>Otautau 9689 | Tūātapere Road, Pukemaori 9682  |
|                    |              | Otautau 3003                             |                                 |

| 03 225 8315                 | 84 Main Street, Ōtautau<br>9610  |                                |
|-----------------------------|--|--------------------------------|
| 027 634 7534                | 44 Rye Street<br>Ōtautau, 9610   |                                |
| 027 405 8903<br>03 225 8807 | 119 Scotts Gap Feldwick<br>Road<br>R D 2, Ōtautau 9682   | admin@morriscontracting.net.nz |
| 027 236 8074                | 314 Ōtautau Drummond<br>Road, Ōtautau 9683   | gm@edgecontracting.co.nz       |
| 027 434 4709                | 68 Main Street, Ōtautau<br>9610  |                                |
| 03 225 8275                 | 94 Bayswater Road,<br>Ōtautau 9683   | operations@heliops.co.nz       |
| 027 266 8877                | 23 Clitheroe Street,<br>Ōtautau 9610   | gecodrilling@gmail.com         |
| 0274 380 837                | 6 Liemen Street, Otautau<br>9610   |                                |
| 03 224 6154                 | 31 Isla Bank Flints Bush Rd,<br>RD 3, Isla Bank, 9683  | admin@milnestransport.co.nz    |
|                             | 83 Clitheroe Street,<br>Otautau 9610   | takitimuag@xtra.co.nz          |
|                             | 027 634 7534<br>027 405 8903<br>03 225 8807<br>027 236 8074<br>027 434 4709<br>03 225 8275<br>027 266 8877<br>0274 380 837 | 9610 027 634 7534              |

## Service stations, supermarkets and food establishments

| Organisation     | Phone        | Address                  | Other details                         |
|------------------|--------------|--------------------------|---------------------------------------|
| Ōtautau Four     | 03 225 8436  | 244 Main Street, Ōtautau | Margaret Drake                        |
| Square           |              | 9641                     |                                       |
| Ōtautau Fresh    | 03 225 8029  | 157 Main Street, Ōtautau | info@otautausv.nz                     |
| Choice           |              | 9610                     |                                       |
| Allied Petroleum | 03 225 8314  | 94 Main Street, Ōtautau  | customerservice@alliedpetroleum.co.nz |
| 24/7 Fuel        |              | 9610                     |                                       |
| NZ Post Centre   | 03 983 1425  | 157 Main Street, Ōtautau |                                       |
| Ōtautau          |              | 9610                     |                                       |
| Connect Cafe     | 03 225 8302  | 134 Main Street, Ōtautau | info@otautauconnect.com               |
|                  |              | 9610                     |                                       |
| Ōtautau Food     | 03 225 8820  | 172 Main Street, Ōtautau |                                       |
| Centre           |              | 9610                     |                                       |
| Ōtautau Cafe     | 03 225 8878  | 164 Main Street, Ōtautau |                                       |
|                  |              | 6910                     |                                       |
| Railway Hotel    | 03 225 8577  | 76-78 King Street,       |                                       |
|                  |              | Ōtautau 9610             |                                       |
| Ōtautau Hotel    | 03 225 8166  | 167 Main Street, Ōtautau | Accommodation available               |
|                  | 021 041 1837 | 9610                     |                                       |

# Education providers, rest home, marae, faith and community organisations

| Organisation               | Phone                       | Address                            | Other details                                  |
|----------------------------|-----------------------------|------------------------------------|--|
| Ōtautau Playcentre         | 09 235 2845<br>027 880 2629 | 100 Main Street,<br>Ōtautau 9610   | otautau@playcentre.org.nz                      |
| Ōtautau School             | 03 225 8320                 | 17 Elles Road, Ōtautau 9610        | Simon Bell<br>office@otautau.school.nz         |
| Drummond<br>Primary School | 03 236 2886                 | 5 Domain Road, Drummond<br>9683    | Tonia Mckenzie<br>office@drummond.school.nz    |
| Heddon Bush<br>School      | 03 236 1144                 | 233 Hall Road, Heddon Bush<br>9783 | Nicola Dunn<br>office@heddonbush.school.nz     |
| Ōtautau Plunket<br>Rooms   | 0800 184 803                | 181 Main Street, Ōtautau<br>9610   | southern.region@plunket.org.nz                 |
| Ōtautau Connect            | 03 225 8302                 | 134 Main Street, Ōtautau<br>9610   | Anita and Abe de Wolde info@otautauconnect.com |
| St Andrews Scout<br>Group  |                             | 191 Main Street, Ōtautau<br>9610   | standrews@group.scouts.nz                      |
| Ōtautau Bowling<br>Club    | 03 225 8683                 | 20 Rye Street, Ōtautau 9610        |  |

## Additional resources

| Organisation      | Phone        | Address                      | Other details            |
|-------------------|--------------|------------------------------|--------------------------|
| Ōtautau Rugby     |              | Holt Park, Kendal Street,    | Mark Joyce               |
| Club              |              | Ōtautau 9610                 | otautaurugby@gmail.com   |
| Blueberry Country | 03 973 2339  | 513 Ōtautau-Drummond Road    | webquery@blueberry.co.nz |
| Ōtautau           |              | RD3, Ōtautau 9683            |                          |
| Wairaurahiri      | 027 672 4222 | 17 Main Street, Otautau 9610 | info@river-jet.co.nz     |
| Wilderness Jet    |              |                              |                          |

## **Community Emergency Hubs**

Community Emergency Hubs provide pre-identified places where the community can gather in the event of an emergency. Not all hubs will be suitable during an emergency, and it is up to the community to decide at the time. It is possible that a new venue will need to be found, but the concept of a location where the community gather is vital during a response as people seek immediate support, shelter, comfort and information.

Each pre-determined location will be provided with an Emergency Community Hub Guide and be able to access advice from Emergency Management Southland if they require further information or support.

#### Community Emergency Hub key holders

| community Emergency riab key norders |             |                    |                                    |  |
|--------------------------------------|-------------|--------------------|------------------------------------|--|
| Name                                 | Phone       | Address            | Key Holders                        |  |
| Main                                 |             |                    |                                    |  |
| Ōtautau Combined                     | 03 225 8436 | 20 Hulme Street,   | Margaret Drake (Ōtautau 4Square) – |  |
| Sports Complex                       |             | Ōtautau 9610       | 03 225 8436                        |  |
| Ōtautau Golf Club                    | 03 225 8135 | 55 Slaughterhouse  | Andre Bekhuis – 03 225 8588        |  |
|                                      |             | Road, Ōtautau 9682 | 027 220 6933                       |  |
|                                      |             |                    | Kelly Tagg - 027 573 5616          |  |
| Ōtautau Scout                        |             | 302 Knutsford      | Alister Campbell – 027 623 6825    |  |
| Camp                                 |             | Road, Ōtautau 9682 |                                    |  |


#### Basic items for a Community Emergency Hub


When opening a Community Emergency Hub, it's essential to bring basic items to support coordination, communication, and community-led response. These items are critical to help the community self-organise, share information, and meet urgent needs during a disaster when emergency services may be delayed. These items may include:

- Water
- Tea, coffee, milk
- Food
- Toilet paper
- First aid kits
- Blankets
- Torches

- Lighters
- BBQ/ LPG bottle
- Games
- Lighting
- Generators/ fuel
- Anything else that you feel is appropriate

Refer to *Southland Community Emergency Hub Guide* for more information on the set up and running of a Community Emergency Hub during an emergency response.





#### Community VHF Radio

A community VHF radio (Very High Frequency radio) is a key tool for communication during emergencies, especially when other forms of communication, like mobile phones or landlines, are unavailable due to network failures or power outages. This can be a communities only way to communicate with the ECC if telecommunications have been disrupted due to an emergency event. Training to become familiar can be provided. Instructions on how the VHF radio are attached to the radio.

| Name              | Place        | Address            | Key Holders                  |
|-------------------|--------------|--------------------|------------------------------|
| Ōtautau Community | Ōtautau Fire | 4 Alderley Street, | Blair Symons – 027 434 0112  |
| VHF Radio         | Station      | Ōtautau 9610       | Ōtautau FENZ Brigade members |

# **Community Response Group Contact Lists**

**Emergency Management Southland** 

| Name                               | Phone         | Email | Other details  |
|------------------------------------|---------------|-------|--|
| EMS Duty Advisor                   | 0800 76 88 45 | _     | 24/7 monitoring and on call for all enquiries        |
| Emergency<br>Management<br>Advisor | 0800 76 88 45 | _     | Oliver Todd - Liaison with the community of Ōtautau. |

Key Community Response Group members

| Name                 | Phone | Email | Other details |
|----------------------|-------|-------|---------------|
| Andrè Bekhuis        |       |       |               |
| Calvin Thomson       |       |       |               |
| Peter Ayson          |       |       |               |
| Michelle Stamp       |       |       |               |
| Jennie Spriggs       |       |       |               |
| Natalie Carran       |       |       |               |
| Diane Fretter        |       |       |               |
| Bronwyn Braven       |       |       |               |
| Jaime Dickson        |       |       |               |
| Robyn Clarke         |       |       |               |
| Nicole Wilson        |       |       |               |
| Peter Morris         |       |       |               |
| Blair Symons         |       |       |               |
| Eunice Roberts       |       |       |               |
| Isobel<br>Dahlenburg |       |       |               |
| Bill Marshall        |       |       |               |
| Robyn Dickson        |       |       |               |
| Brendon Roff         |       |       |               |
| Jeff Broomfield      |       |       |               |
| Clare Robinson       |       |       |               |

| Joseph           |  |  |
|------------------|--|--|
| Meadows          |  |  |
| Christine        |  |  |
| Cameron          |  |  |
| Becky Thomas     |  |  |
| Keiran Drake     |  |  |
| Kelly Tagg       |  |  |
| Karen Crosbie    |  |  |
| Jaspreet Boparai |  |  |
| Edwin Mabonga    |  |  |
| Lindsay          |  |  |
| Youngman         |  |  |
| Lester Wilson    |  |  |
| Gretchen Wilson  |  |  |